# Detroit River International Crossing Study Context Sensitive Solutions Workshop August 24, 2006, 6:30 to 9:00 p.m. DoubleTree Hotel Notes

The 13<sup>th</sup> in a series of Detroit River International Crossing Study (DRIC) community workshops was conducted on August 24, 2006 (Table 1). Its purpose was to work toward a consensus on the vision for the aesthetic treatment of the system – the bridge, plaza and interchange – proposed for a new crossing of the Detroit River between Detroit, Mich., and Windsor, Ontario.

Table 1
Detroit River International Crossing Study
Community Workshops Series

#13	August 24, 2006	Context Sensitive Solutions Workshop – Vision of Bridge, Plaza (Internal) and Interchange
		9
#12	June 22, 2006	Community Planning Process, Illustrative Community Plan and Bus Tour
#11	May 23, 2006	Community Planning Process, Illustrative Community Plans, and Enhancement
		Projects
#10	May 9/10, 2006	SW Detroit Social and Cultural Information Gathering
#9	April 19, 2006	Community, CSS, and Bridge Terminology
#8	March 22, 2006	Community Planning Exercises
#7	March 8, 2006	V.P. Survey and Introduction of the Community Analysis
#6	February 27, 2006	Vision State. Extract./Land Use Goals and Govern. Vision
#5	February 8, 2006	Proposed Plazas w/Preliminary Tie to Bridge/I-75
#4	January 18, 2006	Work Station "Q and A" and Proposed Plaza Locations
#3	January 4, 2006	Visions and Presentation of Preliminary Plaza Locations
#2	December 21, 2005	Visions/First Step to Plaza Location
#1	December 14, 2005	"Prouds" and "Concerns" & Visioning a Successful and Vibrant Area WITH and
		WITHOUT a Bridge

Source: The Corradino Group of Michigan, Inc.

Context Sensitive Solutions (CSS) is a blending of community values and sound engineering (Figure 1). The process, begun in April 2006, continued with the definition of <u>visions</u> in the August workshop and will extend to the November 2006 workshop, when the focus will be on <u>physical</u> preferences. The physical preferences will be refined in a series of CSS workshops in 2007. Parallel to the community input is engineering of the crossing system. At the end of this process, the DRIC work plan now calls for a preferred design to be advanced in the Draft Environmental Impact Statement for two bridge types – cable stay (Figure 2) and suspension (Figure 3) – for each of two crossings: X-10 (Figure 4) and X-11 (Figure 5).

Figure 1
Achieving Context Sensitive Solutions

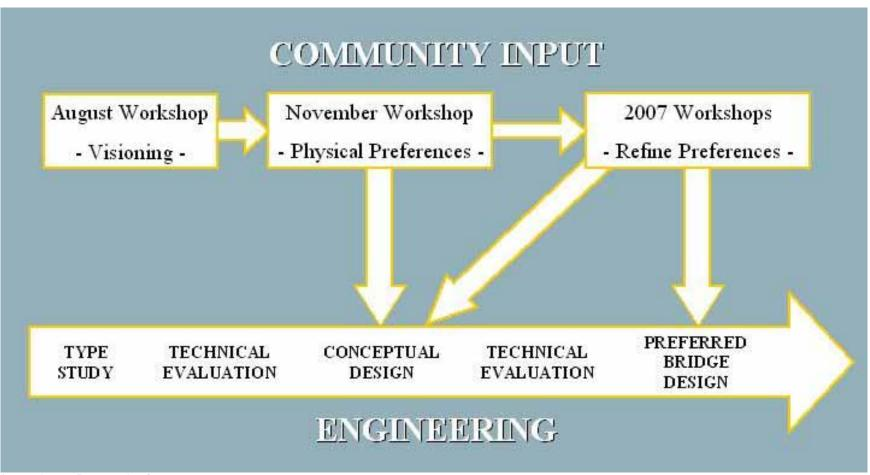


Figure 2
Example Cable Stay Bridge at X-10 (B)



Figure 3 Example Suspension Bridge at X-10 (B)



Figure 4 Crossing X-10: North of Zug Island



Figure 5 Crossing X-11: North of Fort Wayne

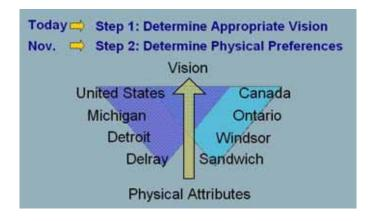


## **Bridge Component of Crossing System**

The August 24<sup>th</sup> workshop was the first step in the two-step process to develop the CSS results. It reflected on the characteristics of local, regional, national and international communities (Figure 6). For the bridge component of the crossing system, the following six visions were focused upon.

- 1. Friendship
- 2. Industry
- 3. Gateway
- 4. Ecology
- 5. History
- 6. Culture

Figure 6
Detroit River International Crossing Study
Vision Process



Following a review of the meaning of each vision (Figures 7 through 12), workshop participants, using an electronic touchpad device, recorded their preference of each then for each river crossing – X-10 and X-11.<sup>1</sup>

The distribution of the preference indications for the bridge vision is shown on Figures 13 through 18 and summarized on Table 2.

Table 2
Detroit River International Crossing Study
Vision Preference Evaluation
Bridge Component

Vision	Crossing X-10		Crossing X-11	
VISIOII	Weighted Average	Rank	Weighted Average	Rank
Friendship	6.76	1	6.06	2
Industry	5.95	3	5.67	4
Gateway	5.93	4	5.98	3
Ecology	4.58	6	5.58	5
History	6.23	2	6.44	1
Cultural	5.52	5	5.23	6

<sup>&</sup>lt;sup>1</sup> It is noted that between 53 and 57 preference scores were recorded for the bridge vision except the "friendship" vision for Crossing X-11. Only 32 preferences were recorded. This was the first application of the preference system and the lack of familiarity may have lessened its use.

## **Detroit River International Crossing Study Example Vision Expressions on Bridges**

Figure 7 Friendship Vision Depiction



Figure 8 **Industry Vision Depiction** 



Figure 9 **Gateway Vision Depiction** 



Figure 10 **Ecology Vision Depiction** 




Figure 11 History Vision Depiction



Figure 12 **Culture Vision Depiction** 



Source: Parsons Transportation Group

Figure 13A Celebrating Friendship Vision Preference: Crossing X-10

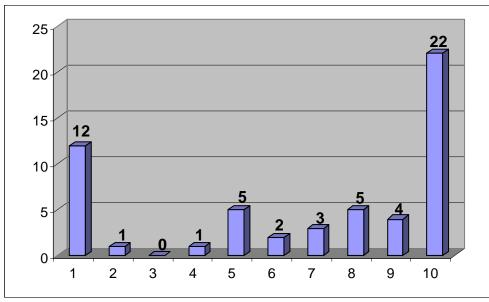


Figure 13B Celebrating Friendship Vision Preference: Crossing X-11

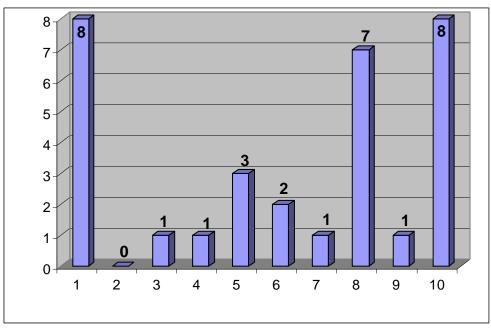


Figure 14A
Industry Vision Preference: Crossing X-10

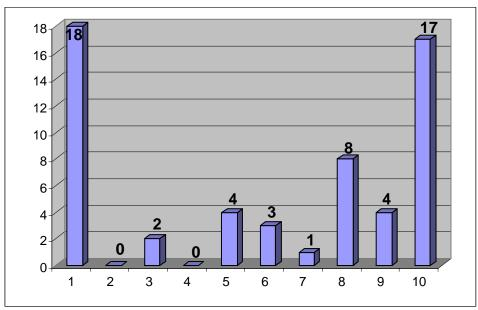


Figure 14B
Industry Vision Preference: Crossing X-11

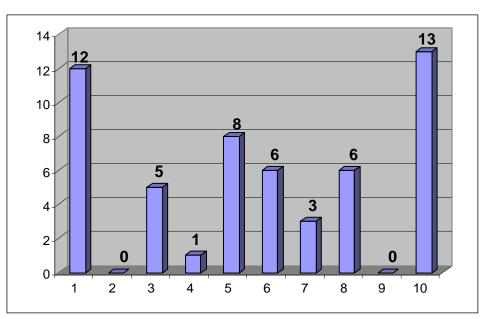


Figure 15A
Gateway Vision Preference: Crossing X-10

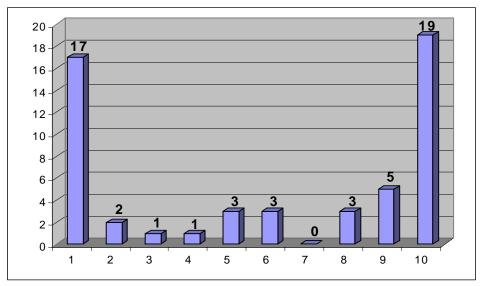


Figure 15B
Gateway Vision Preference: Crossing X-11

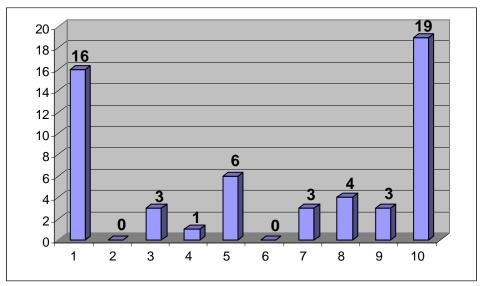


Figure 16A
Ecology Vision Preference: Crossing X-10

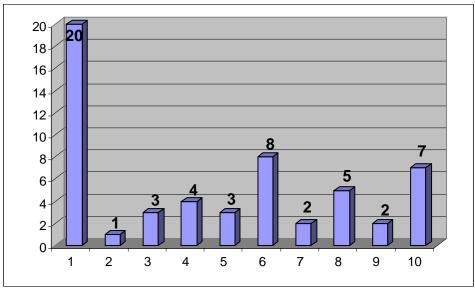


Figure 16B
Ecology Vision Preference: Crossing X-11

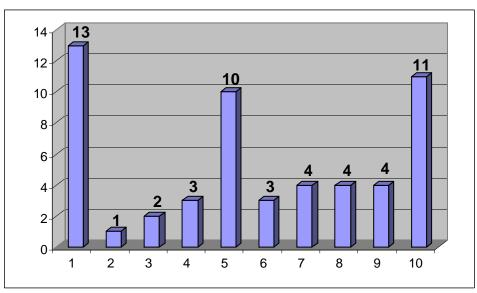


Figure 17A
History Vision Preference: Crossing X-10

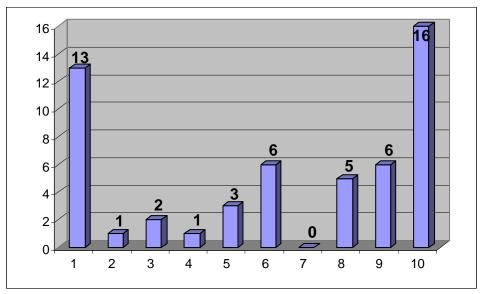


Figure 17B
History Vision Preference: Crossing X-11

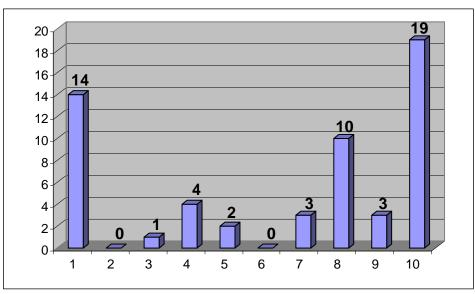


Figure 18A
Culture Vision Preference: Crossing X-10

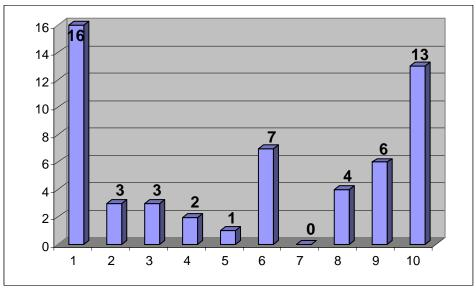
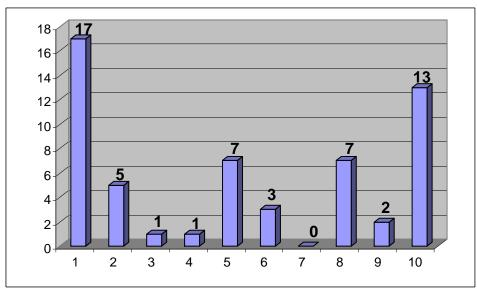


Figure 18B
Culture Vision Preference: Crossing X-11



Overall, on a scale of 1 to 10, with 1 indicating the least preference and 10 the most, the Friendship and History visions for the bridge component were most preferred for each crossing. The least preferred for each crossing were the Ecology and Cultural visions. The Gateway was a very close third preference for Crossing X-11.

## Plaza and Interchange Components

Five broad vision categories were evaluated for the plaza's internal physical features and its interchange with the freeway system.

- Industry
- History
- Geography
- Culture
- Gateway

Following the depictions and explanation of these themes (Figures 19 through 23), the plaza and interchange components of the river crossing system were evaluated for preference on a scale of 1 to 10 – 1 being the least preferred; 10 the most preferred.

The results of the <u>plaza</u> preference evaluation are illustrated on Figures 24 through 28 and summarized on Table 3.

Table 3
Detroit River International Crossing Study
Vision Preference Evaluation

Plaza Component

Weighted Average	Rank
4.67	5
7.91	2
8.58	1
6.63	3
6.42	4
	4.67 7.91 8.58 6.63

Source: The Corradino Group of Michigan, Inc.

On a scale of 1 to 10, clearly the top two preferences are the Geography and History visions. The Industry vision is the least preferred for the plaza component of the crossing system.

Figure 19 Plaza and Interchange **Industry Vision Concepts** 



- Automobile Industry
- Iron Industry
- Your thoughts



Fort Pontchartrain

Figure 20 Plaza and Interchange **History Vision Concepts** 



- Fort Pontchartrain / Detroit
- Great Lakes Transportation
- Your thoughts . . .



Figure 21 Plaza and Interchange **Geography Vision Concepts** 



- City of Detroit
- City of Delray
- The Riverfront
- Your thoughts





Figure 22 Plaza and Interchange **Culture Vision Concepts** 



- Motown
- Heritage
- Your thoughts



Figure 23 Plaza and Interchange **Gateway Vision Concepts** 



- Welcome to the US / Michigan
- Welcome to Delray
- · Your thoughts



Figure 24 "Internal" Plaza Vision Preference: Industry

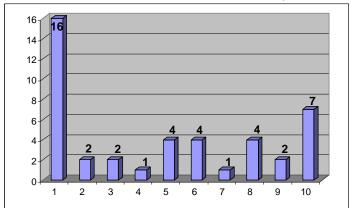


Figure 25 "Internal" Plaza Vision Preference: History

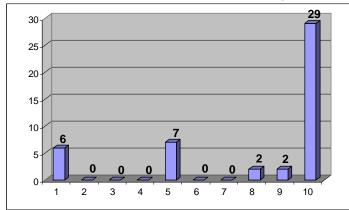


Figure 26 "Internal" Plaza Vision Preference: Geography

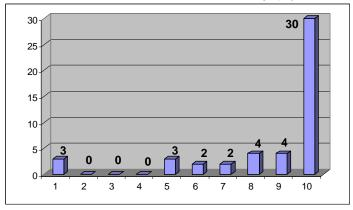


Figure 27 "Internal" Plaza Vision Preference: Culture

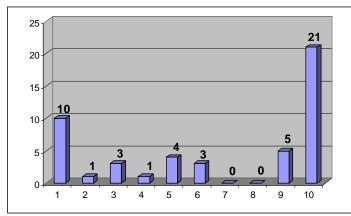
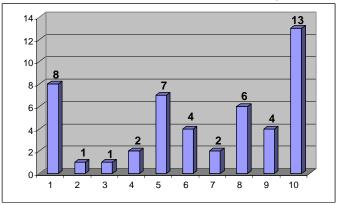


Figure 28 "Internal" Plaza Vision Preference: Gateway



The results of the <u>interchange</u> preference evaluation are illustrated on Figures 29 through 33. The summary of the results indicates, on a scale of 1 (least) to 10 (most), the top two preferences are the Gateway and History visions; Culture is a close third. The least preferred is the Geography vision (Table 4).

Table 4
Detroit River International Crossing Study
Vision Preference Evaluation
Interchange Component

Vision	Weighted Average	Rank
Industry	6.08	4
History	7.63	2
Geography	5.50	5
Culture	7.33	3
Gateway	7.96	1

## Next Step on CSS

The next step in the DRIC Context Sensitive Solutions process is a "simulation workshop" to be held on November 2, 2006, at the IBEW hall (1358 Abbott Street). At that meeting, which will last from 10 a.m. to 7 p.m., the community will be involved in the application of various design treatments to establish the preliminary physical preferences of the crossing system components consistent with the vision preferences established on August 24<sup>th</sup>. This will involve computer simulations and artistic renderings guided by the workshop participants. The preliminary physical concepts will then be refined in workshops conducted in February, April and June 2007.

Figure 29
Interchange Vision Preference: Industry

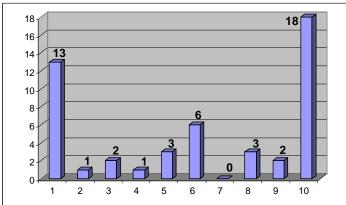


Figure 30
Interchange Vision Preference: History

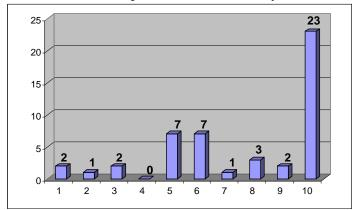


Figure 31
Interchange Vision Preference: Geography

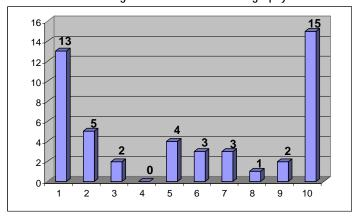


Figure 32 Interchange Plaza Vision Preference: Culture

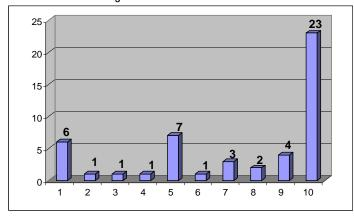
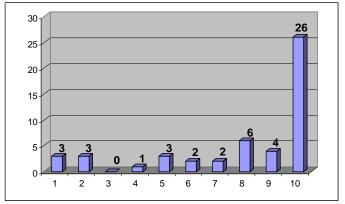


Figure 33 Interchange Vision Preference: Gateway



## **Noise Simulation**

Another part of the workshop was the demonstration of the noise effects of a bridge and plaza based on measurements conducted near the Ambassador Bridge on May 26, 2006 (Figure 34). Noise levels were recorded for 10 minutes each, three times during the day at the five locations shown on Figure 34. The 10-minute average sound levels ranged between 57 and 66 dBA. The noisiest location was the truck plaza (Site No. 5). Overall, the noise near the Ambassador Bridge does not exceed 66 dBA at any measured receptor.

# Noise Measurement Results (10-min Average Sound Level, dBA)

Location	Morning (7:30 – 9:30 AM)	Mid-day (10:00 AM – Noon)	Early Afternoon (1:00 – 3:00 PM)
No. 1: Intersection of St. Anne and Jefferson (south of Fort one block)	58	59	59
No. 2: NE corner of St. Anne and Lafayette (on corner by Ste. Anne Church)	61	62	61
No. 3: NE corner of 18 <sup>th</sup> and Lafayette (near new housing)	58	57	58
No. 4: NE corner of St. Anne Street and Porter (residential corner)	59	60	58
No. 5: SW corner of 21st and Bristol Place	64	66	64

These recorded levels were played one-by-one at the August 24<sup>th</sup> workshop at the same volume at which they were recorded and to adjust them for an indoor environment.

Most people find noises of 65 dBA, or higher, interfere with conversation or watching television. The range of human responses to various sources of noise is illustrated on Figure 35. It is noteworthy the MDOT's policy on mitigating noise from a transportation project is triggered when noise levels over the loudest hour of the day average 66 dBA or more. If an analysis indicates this criterion is met or exceeded, a determination is made whether walls are feasible – can they be built from an engineering point of view? And, reasonable – does the protection offered justify the cost?

Figure 34 Locations At and Around Ambassador Bridge at Which Noise was Recorded (May 26, 2006)



Figure 34 (continued)
Locations At and Around Ambassador Bridge at Which Noise was Recorded
(May 26, 2006)











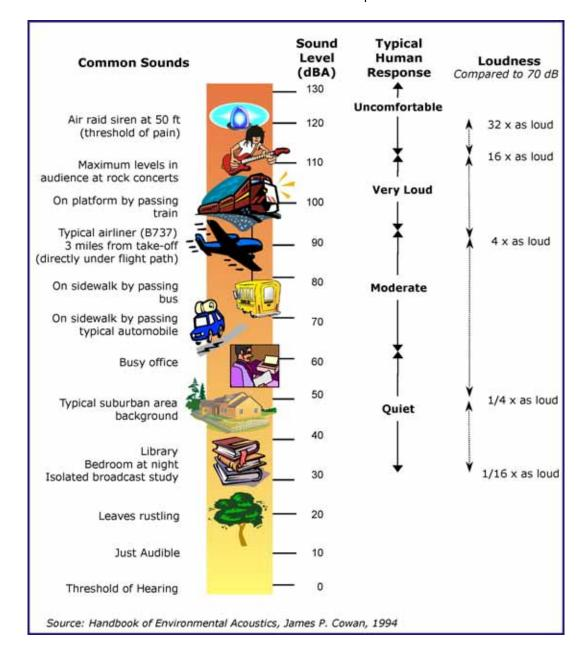


Figure 35 Common Sounds and Human Response

The next steps in the DRIC noise analysis will be to model future traffic on the Bridge and at the proposed plaza. Also, to be modeled is noise on the interchange ramps and along I-75 associated with the proposed new crossing. Then, if warranted, noise mitigation measures will be developed, consistent with MDOT's policy, stated above.

# Detroit River International Crossing Study Context Sensitive Solutions Workshop August 24, 2006, 6:30 to 9:00 p.m. DoubleTree Hotel

# Attendees

1. Margie Anderson Delray Resident

Bessie Barr Detroit Resident (S. Schafer neighborhood)
 Allison Benjamin Southwest Detroit Environmental Vision

4. Sophie Bennett Delray Resident5. Scott Brines Delray Resident

6. Tom Cervenak Peoples Community Services/Delray House

Rosemary Y. Christian
 Shirley Cockrel
 Robert Cross
 St. Paul A.M.E. church
 Delray Resident
 Delray Resident

9. Robert Cross
 10. Mary Ann Cuderman
 11. Milieo DeJohn
 Delray Resident
 Windsor Truck Watch
 Riverview Resident

12. Mike Dempsey Detroit Economic Growth Corporation

13. Yuri Diaz

14. Audrey Ector

15. Ernie Edick

16. Marilyn Edick

Delray Resident

St. Paul A.M.E. church

Delray Business owner

Delray Business owner

17. Robert Fieldbinder CH2M Hill

18. Jackie GilesRiverview Resident19. Robert GilesRiverview Resident20. Pamela GoodeRiver Rouge Resident21. Thelma GoodwinKemeny Recreation Center

22. Allen Gunther
23. Peggy Jo Heilman
24. Robert Heilman
25. Alice Hellgel
26. Mario Hernandez
27. Betty Jarrett
Delray Resident
Delray Resident
Delray Resident
Delray Resident
Delray Resident

28. Karen Kavanaugh Southwest Detroit Business Association

29. Denise Kechego Delray Resident
30. Terry Kennedy Windsor Truck Watch

31. S. Khasnabis Wayne State University student

32. Earlie Kirkwood
 33. Dolores Leonard
 34. Katherine Lago
 35. Edward Mack
 36. Hassan Masbouth
 Delray Resident
 Detroit Resident
 Detroit Business owner

37. Nicole Matthews Delray Resident

38. Terri Mattison Original United Citizens of SW Detroit

39. Doris J. Miller Detroit Resident

40. Sabuasallce Mishu Wayne State University student

41. Barb Moore Detroit Resident (S. Schafer neighborhood)

42. George D. Moore
43. Heidi Mucherie
44. Bill Muir
45. David Nagy
46. Dena Nagy
47. John M. Nagy
48. Marie Nance
St. Paul A.M.E. church
Community Legal Resources
Detroit River Tunnel Partnership
Delray Community Council
Delray Community Council
Kemeny Recreation Center

49. Thomas Nelson, Jr. CH2M Hill

50. Shirley Northcross Detroit City Council member Reeves office

51. Mikle Ohearn
52. Jorge Ovando
53. Maria Ovando
54. Mario Ovando
Delray Resident
Delray Resident
Delray Resident

55. Joe Polack56. Audrey RobinsonDetroit International Bridge CompanyHouse Republican Policy Office

57. Frank Rodriguez Century 21

58. Richard Rowen Madison Heights Resident

59. Olga Savic Office of State Representative Steve Tobocman

60. Richard J. Schleyer Detroit Public Schools

61. Josephine Smith Original United Citizens of SW Detroit

62. Marcell Todd Detroit Planning Commission

63. Steve Toth
Delray Resident
Bluewater Bridge

65. Debra A. Williams Delray Resident/Delray church member

66. Emma Williams Delray Resident

### MDOT

1.	Ebony Alexander	MDOT
2.	Mohammed Alghurabi	MDOT
3.	Tom Hanf	MDOT
4.	Wesley King	MDOT
5.	Bill Land	MDOT
6.	Hugh McNichol	MDOT
7.	Bob Parsons	MDOT
8.	Rita A. Screws	MDOT TSC

#### Consultants

Rachel Bankowitz
 Regine Beauboeuf
 CCRG
 Parsons

3. Josh Bocks The Corradino Group

4. Bruce Campbell Parsons

5. Joe Corradino The Corradino Group

6. Cliff Elling Parsons

7. Yuri Gurovich Wyle Laboratories8. Jim Hartman The Corradino Group

9. Len Kozachuck URS Canada

10. Jeff Mason Hamilton Anderson Associates

11. Harvey Santana12. Ted StoneThe Corradino GroupThe Corradino Group

13. Steve Stroh14. Bradley TouchstoneParsons

15. Juanita Tucker The Corradino Group16. Mark Velicevic The Corradino Group

i:\projects\3600\wp\notes\public meetings\cssworkshop 8-24-06.doc